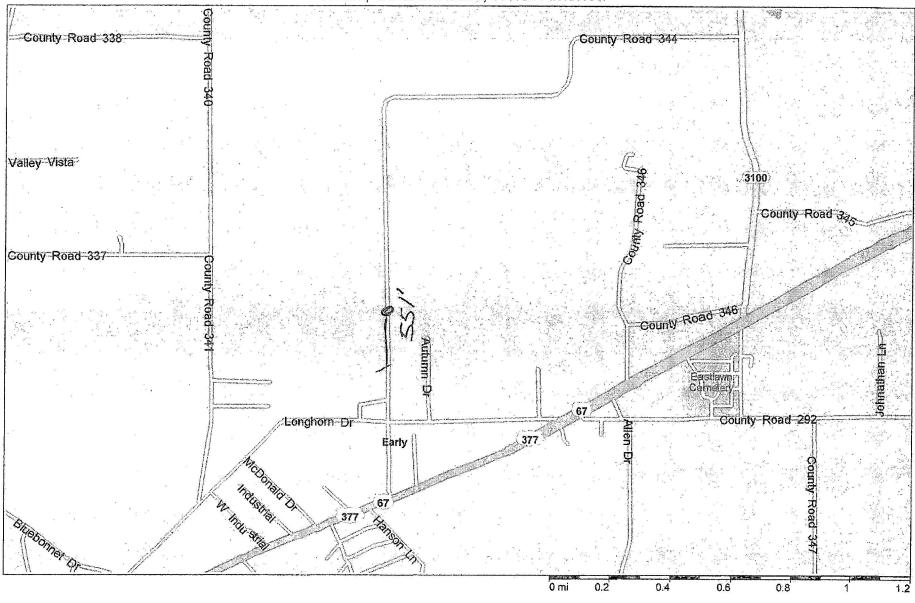
## APPLICATION TO INSTALL PRIVATE LINE

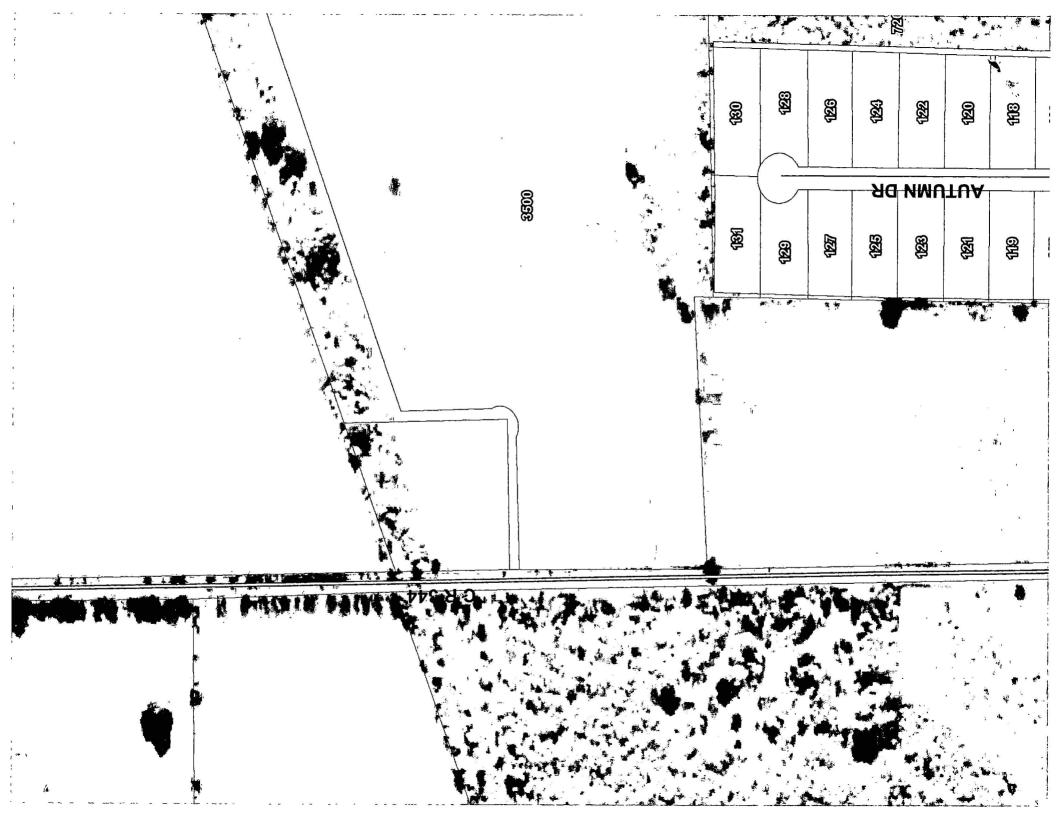
DATE: 14 MAY 2014
TO THE COMMISSIONERS COURT OF BROWN COUNTY,
Application is hereby made by
telephone_electric_gas_ line within the right-of-way and/or across a county road in Brown County,
Texas, as follows:
Precinct # 3 Location: CR 344 This will involve a bore or cut X.
The location and description of the proposed line and associated appurtenances is more fully shown by the
plat of such line attached to this application. The line will be constructed and maintained on the County
right-of-way in accordance with governing laws. And installed at a depth of 24" to 30" below the lowest
level of the bar ditch.
The applicant agrees to remove or relocate such fixtures at his own expense so as to permit the widening or
changing of traffic lanes or reconstruction of the roadbed. Such removal or relocation shall be within 30
days of written notice specifying the fixtures to be moved and indicate the place on the roadway to which
they shall be replaced.
Notwithstanding any other provision contained herein, it is expressly understood that tender of this notice
by the undersigned does constitute a waiver, surrender, abandonment or impairment of any property rights,
franchise, easement, license, authority, permission, privilege or right now granted by law or may be granted
in the future and any provision of provisions so construed shall be null and void.
The Commissioner of the above precinct will be notified of the time and date of installation at least 24
nours in advance.
This permit will become null and void if work is not completed within 90 days from date of acceptance by
he Brown County Commissioners Court.
certify that the above-proposed installation will not impair or harm the ingress and egress of adjacent
andowners.
Construction of this line will begin on or after the 26 day of MAY, 20 14
By KEN THOMAS
Address City of Early
Phone 325-643-545/


May 19, 2014 (Exhibit #2)


## Texas, United States, North America



Copyright @ and (P) 1988–2012 Microsoft Coporation and/or its suppliers. All rights reserved. http://www.microsoft.com/streets/
Certain mappling and direction data @ 2012 NAVTEQ. All rights reserved. The Data for areas of Canada includes information taken with permission from Canadian authorities, including: @ Her Majesty the Queen in Right of Canada, @ Queen's Printer for Ontario. NAVTEQ and NAVTEQ ON BOARD are trademarks of NAVTEQ. @ 2012 by Applied Geographic Solutions. All Prights reserved. Portions @ Copyright 2012 by Woodall Publications Corp. All rights reserved.







	mas
The Commissioner's Cou	urt of Brown County offers no objections to the location
right-of-way and/or cross	sing of your proposed buried line as shown by accompar
drawings and notice date	ed May 14, 2014, except as note
It is further intended that	the Commissioner's Court may require the owner to rel
This line, subject to provi	risions of governing laws, by giving thirty (30) days writ
notice.	
The installation shall not	damage any part of the county road and adequate provisi
must be made to cause a	minimum inconvenience to traffic and adjacent property
	minimum inconvenience to traffic and adjacent property
Please notify Way	
Please notify Way	, Commissioner of Precinct a
Please notify	, Commissioner of Precinct a
Please notify	, Commissioner of Precinct a prior to starting construction of the line, in order that we esent.  BROWN COUNTY COMMISSIONERS C
Please notify	, Commissioner of Precinct a prior to starting construction of the line, in order that we esent.  BROWN COUNTY COMMISSIONERS COOF BROWNWOOD, TEXAS
Please notify	ne 56